
## Draft 2015 Regional Water Supply Plan

Public Information Workshop Tampa Service Office June 30, 2015

> George Schlutermann, P.G., Senior Hydrogeologist Water Supply Section Southwest Florida Water Management District

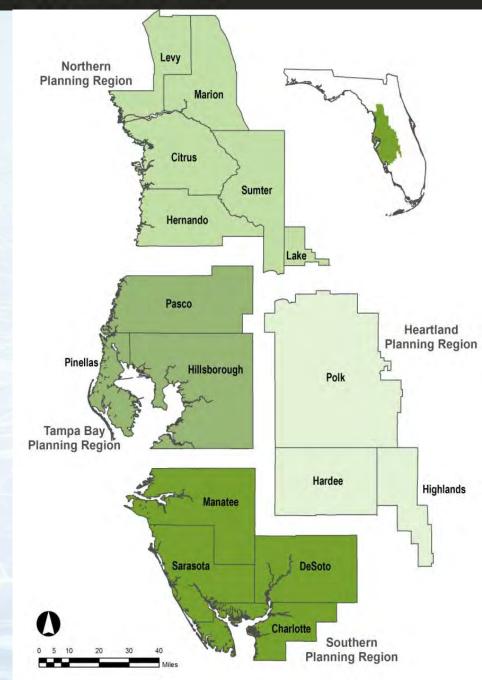


## **Today's Presentation**

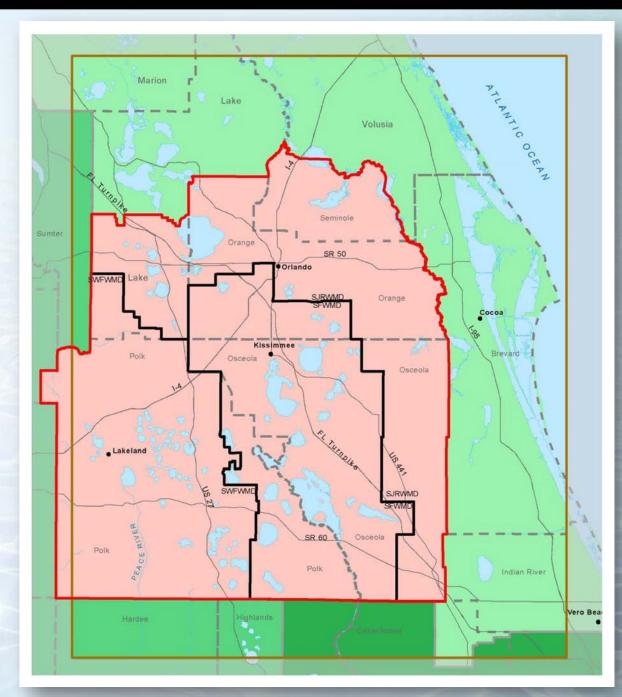
- What is a RWSP?
- Guiding Principles
- Schedule & Public Involvement Process
- RWSP Details
- Community Planning Sheets
- How to Submit Your Comments!

# What is a RWSP?


- Statutorily Mandated
- Water Resource Evaluation
- Demands from All Categories
- How to Meet the Demands
  - Potential Sources
  - Project Options
- Update Every 5 Years
- Funding Mechanisms
- Stakeholder Input



Central Florida Water Initiative (CFWI)



## **District Population Growth**



# **Key Guiding Principles**

- Emphasis on Water Conservation
- Emphasis on Reclaimed Water
- Regional Cooperation on Water Supply Planning
- Focus on Alternative Sources

### **RWSP Schedule**

Activities	Time Frame
Preparation of draft 2015 RWSP	Jan. 2014 – Feb. 2015
Internal/external review of water demand projections	Sept. 2014 – Mar. 2015
Request Governing Board to approve draft RWSP	April 2015
Open public comment and hold public workshops	May 13 – July 31, 2015
Address public comments	May – August 2015
Request Governing Board to approve final RWSP	Oct./Nov. 2015

# **Public Involvement Process**

### **Stakeholders**

- Advisory Committees
- Agriculture
- Environmental Groups
- FDACS
- Mining/Power
- Water Utilities
- Landscape/Recreation Business
- Public
- University of Florida/Institute of Food and Agricultural Sciences Extension Service Offices
- Water Management Districts
- Water Supply Authorities

### **Communication Methods**

- Presentations
- Workshops with webcasts
- Social media and traditional media
- Webpage WaterMatters.org/RWSP



# District Projected Total Water Use and Population

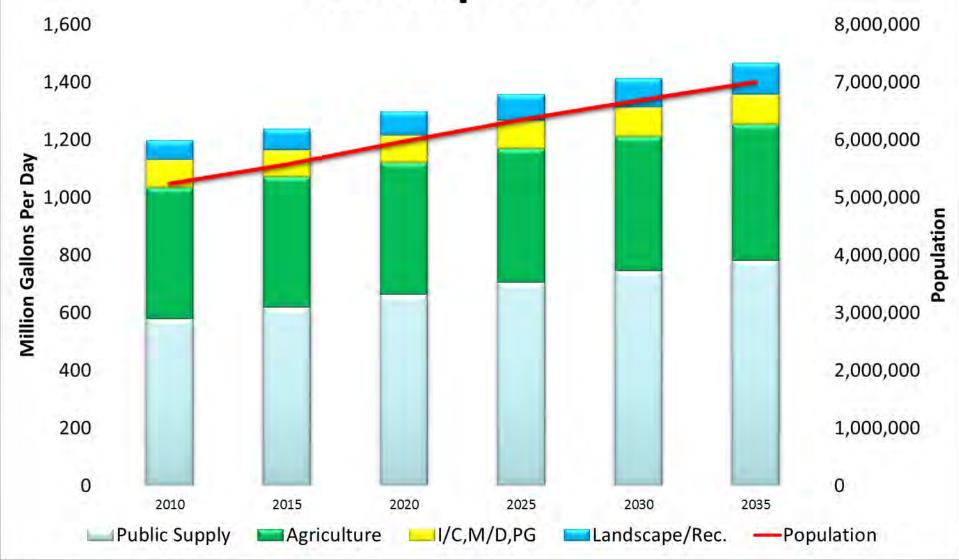


Table 1. Summary of the projected demand by water use sector (5-in-10) (mgd)								
Water Use Category		Total Change						
	2010 Base	2015	2020	2025	2030	2035	mgd	%
Public Supply	577	617	663	706	744	779	202	35%
Agriculture	456	454	457	463	467	471	15	4%
I/C, M/D, PG	98	92	95	98	101	105	7	7%
Landscape/Rec	65	73	81	90	99	109	44	67%
Env. Restoration	-	-	8	25	25	25	25	N/A
Total	1,196	1,236	1,304	1,382	1,436	1,489	293	24%

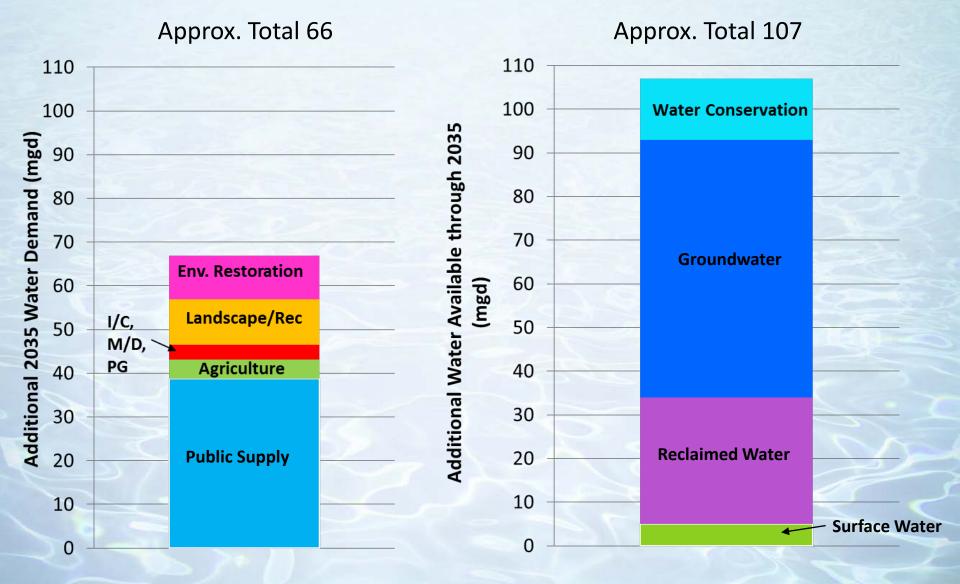
### Table 1. Summany of the president of demand by water was costen (5 in 10) (mad)

# **Meeting Future Demands**

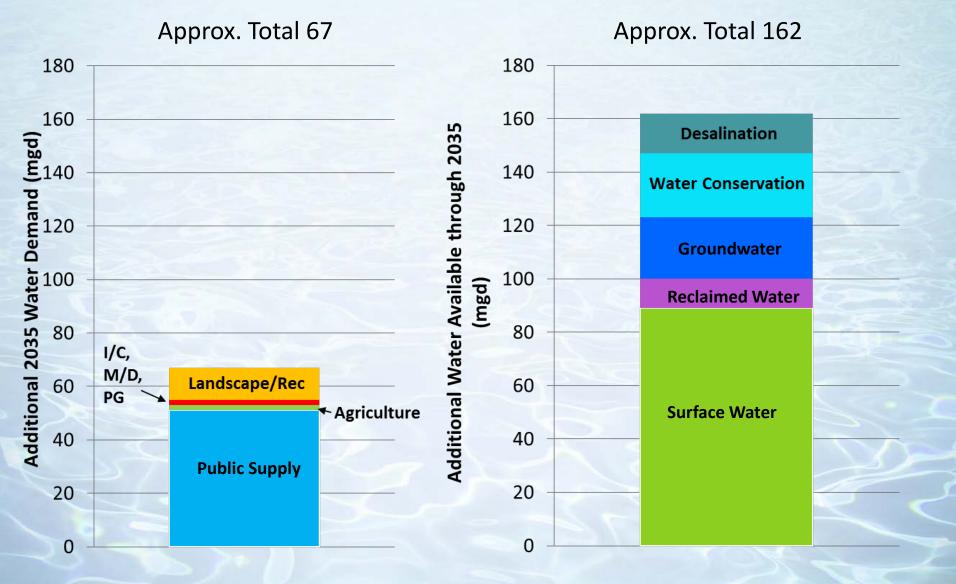
## **Identified Supplies to Meet Demands**

- Conservation
- Reclaimed Water
- Development of Other Water Supplies
  - Groundwater (traditional/brackish)
  - Surface water
  - Seawater
  - Increase storage (reservoirs and ASR)
- Regional Cooperation

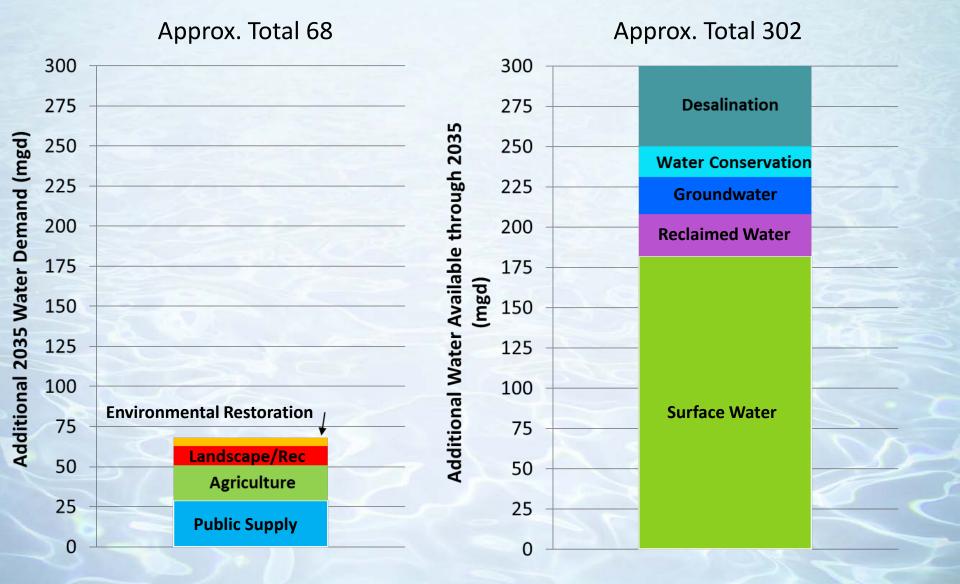
## Heartland Planning Region Projected Water Demand and Water Availability



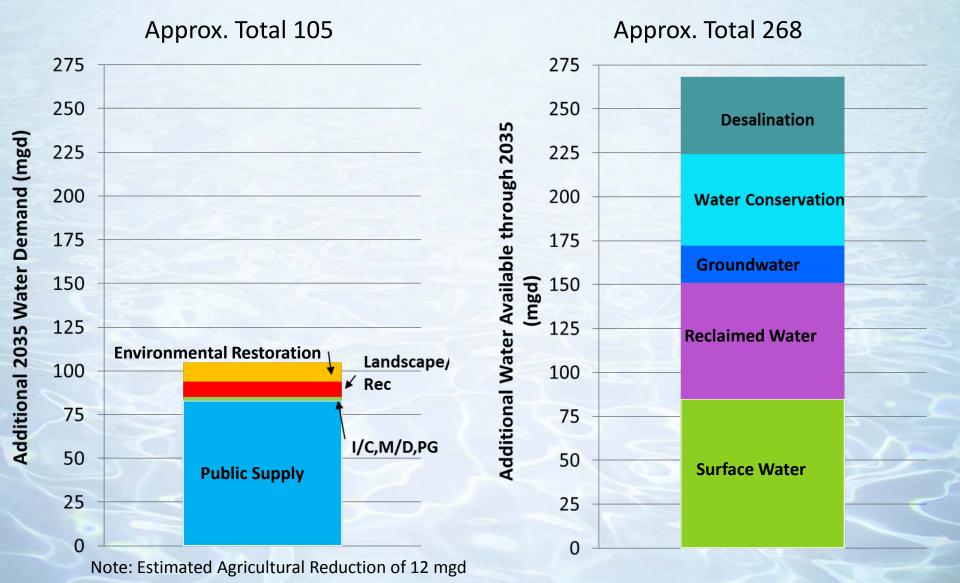
## Northern Planning Region Projected Water Demand and Water Availability



## Southern Planning Region Projected Water Demand and Water Availability



### Tampa Bay Planning Region Projected Water Demand and Water Availability



# **Differences Since 2010 Plan**

- Central Florida Water Initiative
  - Polk and Lake Counties
- Overall comparison shows population estimates reduced and demand projections decreased
  - 2010 Planning Period
    - Total 7,054,429 pop. by 2030, 46% Increase
    - Total Demand 1,620 mgd by 2030, 36% Increase (431 mgd)
  - 2015 Planning Period
    - Total 6,997,940 pop. by 2035, 33% Increase
    - Total Demand 1,491 mgd by 2035, 24% Increase (294 mgd)

# **Local Government Requirements**

<u>After</u> the District's approval of the 2015 Regional Water Supply Plan:

- Per 163.3177(6)(c)3, F.S., Local Governments must amend their comprehensive plan to include a 10-year Water Supply facilities work plan within 18 months of RWSP update and submit to Dept. of Economic Opportunity, the WMDs and other state agencies
- Work Plan must demonstrate:
  - Sufficient water supply for at least next 10 years
  - Sufficient projects to address projected demand

# **Community Planning Sheets**

To assist Local Governments with this requirement the District will be:

- Providing data
- Facilitating public workshops

	TAN	IPA BAY	PLANNING	REGION	1			
TARPON SPRINGS								
DEMANDA NA LYSIS								
	2008	2010	2015	2020	2025	2030	WUP (WSD)	PER C WATE (2003
CITY OF TARPON SPRINGS UTILITY								trade
Municipal Population Served	24581	25262	26053	26836	27236	27236		
Demand (MGD)	2.704	2.775	2.862	2.948	2.992	2.992	1.380	t
Total Utility Service Area Population	27341	28137	29118	30010	30449	30449	1.380	1
Demand (MGD)	3.008	3.095	3.203	3.301	3.349	3.349		
PINELLAS COUNTY UTILITIES								
Municipal Population Served	53	53	54	58	60	60		
Demand (MGD)	0.006	0.005	0.005	0.005	0.007	0.007	1.343	1
Total Utility Service Area Population	37 452 5	380097	368216	401241	410017	410017	1.040	
Demand (MGD)	40.074	40.670	41.539	42.933	43.872	43.872		
DOMESTIC SELF SUPPLY								
Municipal Population Served	86	99	120	120	120	120		7
Demand (MGD)	0.009	0.011	0.013	0.013	0.013	0.013		-
MUNICIPAL POPULATION	24720	25414	26227	27014	27416	27416		11
TOTAL DEMAND (MUNICIPAL)	2,719	2796	2.885	2971	3.016	3.016		
TOTAL DE MAND (UTILITIES)	43.091	43.776	44.755	46.244	47.234	47.234		
TOTAL DE MAND (UTILITIES)	43.091			* Weighted		1.000	serving within con	nm unityr)ui
TOTAL DE MAND (UTILITIES)	43.091		44.755 Y ANA LY \$	* Weighted		1.000	serving within con	nm unity jur
TOTAL DE MAND (UTILITIES) EXISTING SOURCES		SUPPL	Y ANA LY S	* Weighted		1.000	serving within con	am unityr)ur
EXISTING SOURCES			Y ANA LY S	* Weighted		1.000	serving within con	am unity jur
EXISTING SOURCES Total Utility WUP Quantities		SUPPL CURRENT Y 2.72	-Y ANA LY 3 	* Weighted		1.000	serving within con	an wilay)w
EXISTING SOURCES Total UXIIIy W UP Quantities Total Domesto Self Supply		SUPPI CURRENT Y 2.75 0.00	-Y ANA LY 3 	* Weighted		1.000	serving within con	an majak)m
EXISTING SOURCES Total Utility WUP Quantities		SUPPL CURRENT Y 2.72	-Y ANA LY 3 	* Weighted		1.000	serving with con	יש(עלוהש או
EXI STING SOURCE S Total Willy WUP Quantities Total Domestic Self Supply Water Supply Authority WUP Quantities		SUPPL CURRENT Y 2.72 0.00 1420	-Y ANA LY 3 	* Weighted		1.000	serving within don	niyin m
EXISTING SOURCES Total UXIIIy W UP Quantities Total Domesto Self Supply		SUPPI CURRENT Y 2.75 0.00	-Y ANA LY 3 	* Weighted		1.000	serving within dow	ען,קורע אי
EXI STING SOURCE S Total Willy WUP Quantities Total Domestic Self Supply Water Supply Authority WUP Quantities		SUPPL CURRENT Y 2.7; 0.00 1 42; 145;	-Y ANA LY 3 	* Weighted		1.000	serving within dow	
EXI STING SOURCE S Total Willy WUP Quantities Total Domestic Self Supply Water Supply Authority WUP Quantities Total Current Yield TOTAL UTILITIES SERVING COMMUNITY SURP		SUPPL CURRENT Y 2.7; 0.00 1 42; 145;	-Y ANA LY 3 	* Weighted		1.000		
EXISTING SOURCES Total Utilly WUP Quant Les Total Domesto Sell'Supply Water Supply Authority WUP Quantities Total Current Yield	ulus/peric	SUPPL CURRENT Y 2.7; 0.00 1 42; 145;	Y ANALYS DE D (MOD) 23 39 316 348	* Weighted	mean per ca	1.000	M	
EXI STING SOURCE S Total Willy WUP Quantities Total Domestic Self Supply Water Supply Authority WUP Quantities Total Current Yield TOTAL UTILITIES SERVING COMMUNITY SURP	ulus/peric	SUPPL CURRENT Y 2.7 0.00 1 420 1 45.0 1 45.0	Y ANALYS DE D (MOD) 23 39 316 348	* Weighted	mean per ca	olia ofutities	M	
EXISTING SOURCES Total Utility WUP Quantities Total Domestic Self Supply Water Supply Authority WUP Quantities Total Current Yield TOTAL UTILITIES SERVING COMMUNITY SURP FUTURE SOURCE OPTIONS*	ulus/peric	SUPPL CURRENT Y 2.7 0.00 1 420 1 45.0 1 45.0	Y ANALY3 23 39 36 316 348	* Weighted	mean per a	olia ofutities	N.	
EXI STING SOURCE S Total Willy WUP Quantities Total Domestic Self Supply Water Supply Authority WUP Quantities Total Current Yield TOTAL WILLITIES SERVING COMMUNITY SURP FUTURE SOURCE OPTIONS* Conservation	ulus/peric	SUPPI CURRENT Y 2.7; 0.0; 142; 145; 145; 145; 145; 145; 145; 145; 145	Y ANALY3 NED (1490) 23 39 516 048	* Weighted	mean per ca Ru Cty o	pila ofutilities	אע באזדע ngs Ut Illies	
EXISTING SOURCES Total Utility WUP Quantities Total Domesto Self Supply Water Supply Authority WUP Rushitides Total Current Yield TOTAL UTILITIES SERVING COMMUNITY SURP FUTURE SOURCE OPTIONS* Conservation Indoor	ulus/peric	SUPPL CURRENT Y 2.7: 0.00 142: 145:0 145:0 17)	Y ANA LY3 23 39 316 348 448 448 55	* Weighted	mean per ca Ri Cty o Cty o	ulla ofudities	NK ENTITY ngs Utilities ngs Utilities	
EXISTING SOURCES Total Utility WUP Quantities Total Domesto Self Supply Water Supply Authority WUP Quantities Total Current Yield TOTAL UTILITIES SERVING COMMUNITY SURP FUTURE SOURCE OPTIONS* Conservation Indoor Outdoor	ulus/peric	SUPP1 CURRENT V 2.7 0.00 1423 1453 1455 1455 1455 10 10 0.25	Y ANALY3 23 39 316 348 . MELD (MG 34 34 35 28	* Weighted	mean per ca Ru Cty o Cty o Cty o	esseowsieLes (Tarpon Sprä Tarpon Sprä	W. ENTITY ngs Utilities ngs Utilities ngs Utilities	
EXISTING SOURCES Total Utility WUP Quantities Total Domest Diself Supply Water Supply Authority WUP Quantities Total Current Yield TOTAL UTILITIES SERVING COMMUNITY SURP FUTURE SOURCE OPTIONS* Conse Mation Indoor Rectained	ulus/peric	SUPPI CURRENT Y 2.7; 0.0; 142: 145:0 145:0 17) 10 FOTENTIAN 1.0; 0.2; 1.0; 1.0;	Y ANALY3 NED (MOD) 23 19 16 048 1 YIELD (MG 84 15 28 00	* Weighted	mean per ca Ru Cty o Cty o Cty o	utta ofuttities eseowsieLE (Tarpon Sprit (Tarpon Sprit (Tarpon Sprit	NV. ENTITY ngs Utilities ngs Utilities Nater	

### **Regional Water Supply Plan**

RWSP Home | Northern Region | Tampa Bay Region | Heartland Region | Southern Region

The District's Regional Water Supply Plan assesses the projected water demands and potential sources of water to meet demands over a 20-year period. The Plan is updated every five years, in accordance with Section 373.709, Florida Statutes.

### Why We Do It

The 2015 Regional Water Supply Plan (RWSP) is an assessment of projected water demands and potential sources of water to meet these demands in the Southwest Florida Water Management District (District) for the period from 2015 through 2035. The RWSP consists of an executive summary and four geographically-based volumes that correspond to the District's four designated water supply planning regions (Northern, Tampa Bay, Heartland and Southern).

#### A Framework for the Future

The RWSP provides a framework for future water management decisions in the District and demonstrates how water demands can be met through a combination of alternative water sources, fresh groundwater and water conservation measures.

The District's first RWSP was published in 2001 and is updated every five years. The District updates the RWSP with significant public comment to ensure all stakeholders with the opportunity for input.

For the 2015 RWSP, the District will hold public workshops, with live webcasting, to provide status updates, answer questions and solicit public comment. The District has also developed this webpage to provide public drafts of the

documents, advertise public workshops, and solicit comments from all interested stakeholders including the public. This process will help shape the final draft of the RWSP.

### Tentative RWSP Schedule

Month	Activities
January – December 2014	Preparation of draft 2015 RWSP
September 2014 – Mar. 2015	Initial internal and external review of water demand projections
April 2015	Governing Board presentation and request to release the draft RWSP to the
	public
May 13 – July 31, 2015	Public comment period on draft RWSP
May – July 2015	Four public workshops
October/November 2015	Present to the Governing Board a request to approve the 2015 RWSP

2015 Regional Water Supply Plans »

2015 RWSP Workshops & Presentations »

#### Previous Regional Water Supply Plans

- 2010 Regional Water Supply Plan
- 2006 Regional Water Supply Plan
- 2006 Public Comments and District Responses
- 2001 Regional Water Supply Plan

#### Contact Info

For additional information, questions and to submit comments, please **contact George Schlutermann**, P.G., senior hydrogeologist, at 1-800-423-1476 (FL only), ext. 4212.

If you would like to receive email updates about the Regional Water Supply Plan, sign up here:

Email Updates»

### WaterMatters.org/RWSP





### **Regional Water Supply P**

RWSP Home | Northern Region | Tampa Bay Region | Heartland Region | Southern Region

### 2015 Regional Water Supply Plan



The draft 2015 Regional Water Supply Plan (RWSP) is available for public review and comment. The RWSP consists of an executive summary and four geographically based volumes that correspond to the District's four designated water supply planning regions (Northern, Tampa Bay, Heartland and Southern).

The District is accepting public comment on the draft RWSP through the online comment form, emails to the project manager, and through the mail. The last day to submit public comments is July 31, 2015. Comments and questions will be addressed and tracked in a 2015 Public Comments and District Responses document that will be posted on this webpage.

#### Draft 2015 Regional Water Supply Plan

- Executive Summary
- Northern Region
- Tampa Bay Region
- Heartland Region
- Southern Region
- · Appendix 2-1 Priority List and Schedule for MFLs
- Appendix 2-2 MFL Methodologies
- Appendix 3-1 Demand Projections for Agriculture
- Appendix 3-2 Demand Projections for Industrial/Commercial, Mining/Dewatering, Power Generation
- Appendix 3-3 Demand Projections for Public Supply
- Appendix 3-4 Demand Projections for Landscape/Recreation
- Appendix 4-1 Reclaimed Water Existing and Future by County
- Appendix 4-2 Criteria for Determining Potential Availability for Rivers

### Public Comment

The District would like your opinion about the draft 2015 RWSP. Please submit your comments by clicking on the link below.

Submit Comments



2015 Regional Water Supply Plans »

2015 RWSP Workshops & Presentations »

- Previous Regional Water Supply Plans
- 2010 Regional Water Supply Plan
- 2006 Regional Water Supply Plan
- · 2006 Public Comments and District Responses
- 2001 Regional Water Supply Plan

### Contact Info

For additional information, questions and to submit comments, please contact

#### George Schlutermann,

P.G., senior hydrogeologist, at 1-800-423-1476 (FL only), ext. 4212.

If you would like to receive email updates about the Regional Water Supply Plan, sign up here:





# **How to Submit Your Public Comment**

Please submit comments by July 31, 2015 using one of the following methods:


- Complete a Public Comment Card and leave in the Comment Box
- Use the online comment form available at *WaterMatters.org/RWSP*
- Email comments to <u>George.Schlutermann@watermatters.org</u>
- Mail comments to: George Schlutermann, P.G.

SWFWMD 2379 Broad St. Brooksville, FL 34604

# **Upcoming Public Involvement**

- Public comment period
  - Started May 13, 2015
  - Ends July 31, 2015
- Public workshops
  - Brooksville: May 28 with live webcast All sectors
- Power Loss 🔍 Tampa: June 18 with live webcast AG sector
  - Tampa: June 30 with live webcast All sectors
  - Sarasota: July 21 with live webcast All sectors
  - Inverness: July 23 All sectors
  - Webcasts to be recorded for webpage
  - Additional presentations/meetings, as needed

## Now to our moderator, AND THEN QUESTIONS AND COMMENTS



## **PUBLIC COMMENTS AND QUESTIONS**

- Questions/comments from live audience
- Questions/comments from online chat
- Public comments cards from audience
- Email feedback: <u>George.Schlutermann@WaterMatters.org</u>



## **Questions?**